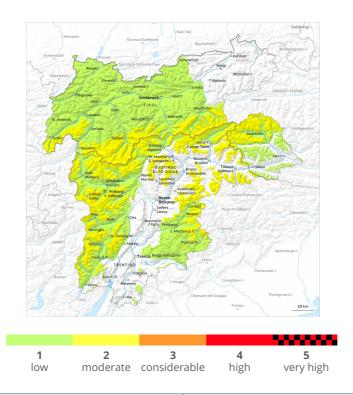
Published 03 12 2018, 17:28



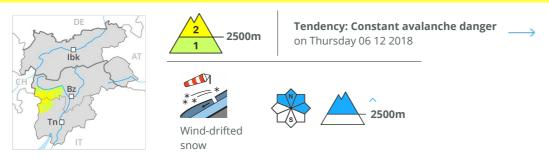


Danger level	Characteristics	Recommendations for backcountry recreationists
5 very high	<b>Disaster situation</b> Numerous large and very large natural avalanches can be expected. These can reach roads and settlements in the valley.	You are advised not to engage in winter sports beyond open ski runs and trails.
4 high	Very critical avalanche situation  Natural and often large avalanches are likely. Avalanches can easily be triggered on many steep slopes. Remote triggering is typical. Whumpf sounds and shooting cracks occur frequently.	Stay on moderately steep terrain. Heed runout zones of large avalanches. Unexperienced persons should remain on open ski runs and trails.  Around 10 % of avalanche fatalities.
3 considerable	Critical avalanche situation  Whumpf sounds and shooting cracks are typical. Avalanches can easily be triggered, particularly on steep slopes with the aspect and elevation indicated in the avalanche bulletin.  Natural avalanches and remote triggering can occur.	The most critical situation for backcountry recreationists. Select best possible route and take action to reduce risks. Avoid very steep slopes with the aspect and elevation indicated in the avalanche bulletin.  Unexperienced persons are advised to remain on open ski runs and trails.  Around 50 % of avalanche fatalities.
<b>2</b> moderate	Mostly favourable avalanche situation  Warning signs can occur in isolated cases. Avalanches can be triggered in particular on very steep slopes with the aspect and elevation indicated in the avalanche bulletin. Large natural avalanches are unlikely.	Routes should be selected carefully, especially on slopes with the aspect and elevation indicated in the avalanche bulletin. Travel very steep slopes one person at a time. Pay attention to unfavourable snowpack structure (persistent weak layers, old snow problem).  Around 30 % of avalanche fatalities.
1 low	Generally favourable avalanche situation  No warning signs present. Avalanches can only be triggered in isolated cases, in particular on extremely steep slopes.	Travel extremely steep slopes one person at a time and be alert to the danger of falling.  Around 5 % of avalanche fatalities.

Published 03 12 2018, 17:28



## **Danger Level 2 - Moderate**



### Fresh wind slabs require caution.

The fresh wind slabs are lying on unfavourable layers. The avalanche prone locations are to be found in particular in northwest to north to southeast facing aspects above approximately 2500 m and at transitions from a shallow to a deep snowpack. Winter sport participants can release avalanches in isolated cases, including medium-sized ones. Apart from the danger of being buried, restraint should be exercised as well in view of the danger of avalanches sweeping people along and giving rise to falls. The Avalanche Warning Service currently has only a small amount of information that has been collected in the field, so that the avalanche danger should be investigated especially thoroughly in the relevant locality.

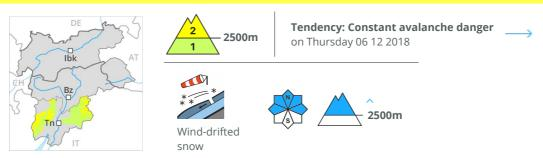
#### Snowpack

Fresh and older wind slabs are in many cases small and can only be released by large loads in most cases. The old snowpack will be quite well bonded.

Published 03 12 2018, 17:28



## **Danger Level 2 - Moderate**



The wind slabs are easy for the trained eye to recognise and to be assessed with care and prudence.

The old snowpack remains in most cases well bonded. In some cases various wind slab layers are lying on the smooth surface of an old snowpack.

### Snowpack

**Danger patterns** (dp 1: deep persistent weak layer)

Fresh and older wind slabs represent the main danger.

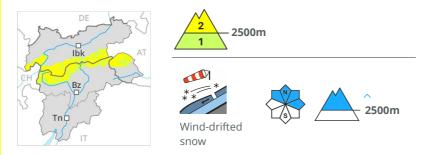
### Tendency

The snowpack remains in most cases favourable.

Published 03 12 2018, 17:28



## **Danger Level 2 - Moderate**



#### Fresh wind slabs require caution.

The fresh wind slabs are lying on unfavourable layers. The avalanche prone locations are to be found in particular in northwest to north to southeast facing aspects above approximately 2500 m and at transitions from a shallow to a deep snowpack. Winter sport participants can release avalanches in isolated cases, including medium-sized ones. Apart from the danger of being buried, restraint should be exercised as well in view of the danger of avalanches sweeping people along and giving rise to falls. The Avalanche Warning Service currently has only a small amount of information that has been collected in the field, so that the avalanche danger should be investigated especially thoroughly in the relevant locality.

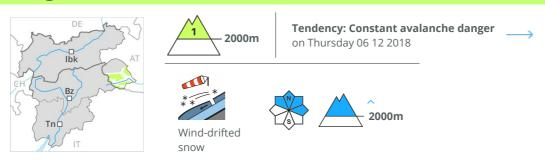
#### Snowpack

In particular in the northwest up to 30 cm of snow. fell above approximately 2000 m. The fresh snow and wind slabs are lying on top of a quite favourable old snowpack.

Published 03 12 2018, 17:28



### **Danger Level 1 - Low**



From a snow sport perspective, in most cases insufficient snow is lying in all altitude zones. The avalanche conditions are generally favourable.

Currently there are favourable conditions generally. The avalanche prone locations are to be found in particular adjacent to ridgelines in northwest to north to east facing aspects above approximately 2000 m. Wind slabs can in isolated cases be released by large loads. Elsewhere, avalanches can scarcely be released.

### Snowpack

**Danger patterns** 

dp 6: cold, loose snow and wind

In the last few days rather small wind slabs formed in particular adjacent to ridgelines. These have bonded quite well with the old snowpack.

### Tendency

Hardly any increase in avalanche danger.

## Avalanche Forecast

# **Tuesday 04 12 2018**

Published 03 12 2018, 17:28



## **No Rating**





From a snow sport perspective, in most cases insufficient snow is lying.

Published 03 12 2018, 17:28



### **Danger Level 1 - Low**





**Tendency: Constant avalanche danger** on Thursday 06 12 2018









From a snow sport perspective, in most cases insufficient snow is lying in all altitude zones. The avalanche conditions are generally favourable.

Currently there are favourable conditions generally. The avalanche prone locations are to be found in particular adjacent to ridgelines in northwest to north to northeast facing aspects above approximately 2500 m. Wind slabs can still in isolated cases be released by large loads. Elsewhere, avalanches can scarcely be released.

#### Snowpack

**Danger patterns** 

dp 6: cold, loose snow and wind

Over a wide area 20 cm of snow, and even more in some localities, fell above approximately 2000 m. In the last few days rather small wind slabs formed in particular adjacent to ridgelines. These have bonded quite well with the old snowpack.

## Tendency

Hardly any increase in avalanche danger.

## Avalanche Forecast

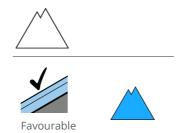
# **Tuesday 04 12 2018**

Published 03 12 2018, 17:28



## **No Rating**





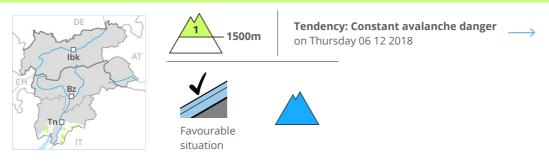
situation



Published 03 12 2018, 17:28



## **Danger Level 1 - Low**



The snowpack remains generally well bonded.

The snowpack remains favourable at intermediate altitudes.

## Snowpack

The surface of the snowpack is frozen, but not to a significant depth and will soften during the day.

### **Tendency**

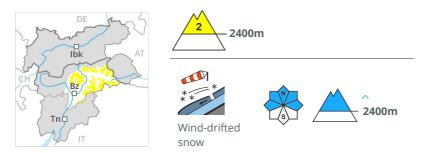
The snowpack will be quite stable.



Published 03 12 2018, 17:28



## **Danger Level 2 - Moderate**



### Below approximately 2500 m hardly any snow is lying.

The avalanche prone locations are to be found in particular in gullies and bowls in west to north to east facing aspects above approximately 2400 m. Even a small avalanche can sweep snow sport participants along and give rise to falls. The Avalanche Warning Service currently has only a small amount of information that has been collected in the field, so that the avalanche danger should be investigated especially thoroughly in the relevant locality.

#### Snowpack

Below approximately 2400 m a little snow is lying. The conditions are unfavourable for ski touring.